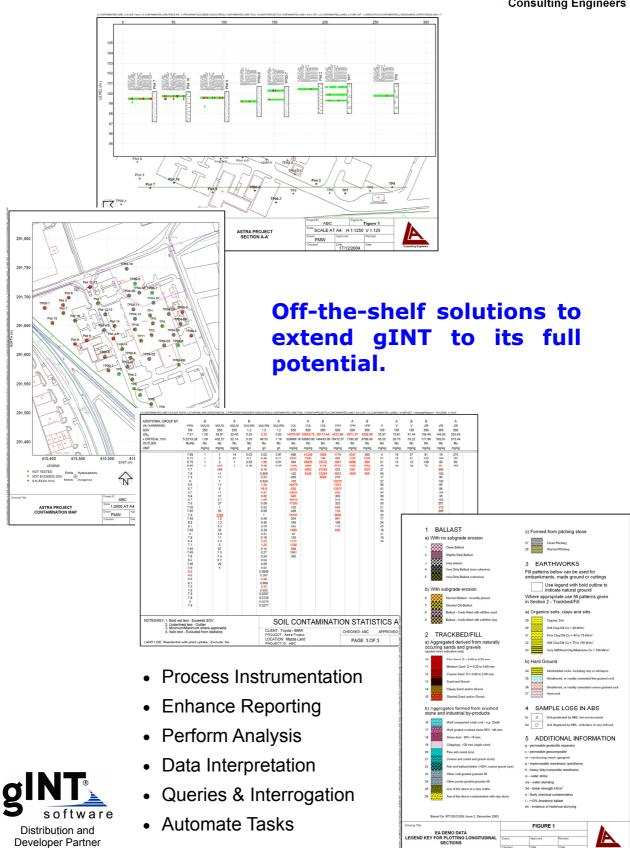
Extend the Capabilities of gINT... with LA gINT Tools.

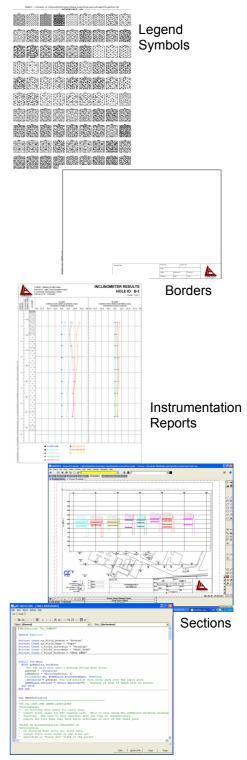




Basic Tools

LA gINT Tools are built for use with the gINT AGS3 data structure but can be adopted to suit any data structure. They are specifically aimed at the UK market, but many are applicable worldwide. These Tools are in addition to the standard files shipped with all gINT Software products and the free downloads available from gINT Software.

LA gINT Tool	Description	Price
AGS 3.1 Legend Symbols	Over 140 BSI material symbols for common soils (based on 1 major constituent and up to 3 minor constituents) and rocks using the AGS 3.1 numeric naming system.	£50.00
Descriptive Legend Symbols	Over 140 BSI material symbols for common soils (based on 1 major constituent and up to 3 minor constituents) and rocks using the gINT descriptive naming system.	£50.00
Legend Symbols Auto Picker	gINT Rules which automatically pick the legend code based on a strata description.	£ 50.00
Legend Symbols Auto Converter	gINT Rules Add-ins which automatically converts descriptive legend codes (gINT standard) to numeric legend codes (AGS 3.1 standard) and vice versa.	£ 50.00
Coordinate Calculator	gINT Rules add-ins to calculate NAT coordinates and elevation based on LOC coordinates and elevation.	£ 50.00
Railway Symbols	39 material symbols based on RT/CE/C/039 - issue 2 - December 2003 for railways geotechnical sections, associated tile symbols, legend key graphical text report and A4 portrait figure sheet drawing block.	£ 50.00
Drawing Templates	Contains 9 drawing borders formatted to A4, A3 and A1 size, including 2 title block styles, track codes and figure title block user report variable text links.	£ 35.00




gINT Rules


Tools under development

Piezometer, VW Piezometer, Geotechnical Fences, Geotechnical Plans, Inclinometer, Extensometer, Auto Invoicing, and Down Hole Geophysics.

Contaminated Land Tool

Data management, statistical analysis to CLR7, visualisation and reporting of soil contamination data.







Ask for a free online demo and 30 day trial!!

Price

Standard Edition: £450

Advanced Edition: £635

Shipping within UK or Ireland

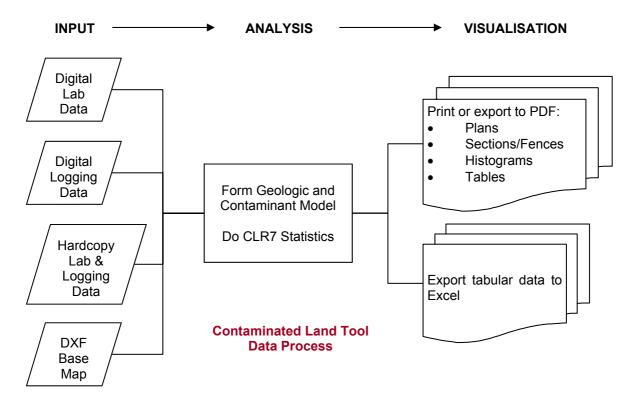
£10

Licenses are per seat.

Upgrade from Standard to Advanced Edition: £185

All prices exclude VAT.

Feature	Standard	Advanced
Import AGS, XLS, CSV, TXT, and MDB Data.		
Import DXF base plan.		
Database designed around the AGS3 data structure.		
Entry or import of logging information and geologic interpretation.		
Statistical populations based on determinand, test type, units, and site sub division.		
Statistical populations based on sample depth, or depth range such as geology code.		
User defined land use for each site sub division or one land use for the entire site/project.		
User defined determinands, SGV, test type, unit and land use combinations.		
User defined minimum population size to calculate statistics.		
Exclusion of statistical outliers from statistical populations.		
User defined upper percentile bound for mean value test.		
User defined critical percent values for maximum value test.		
Screening of results and computation of the statistical tests defined in CLR7.		
No practical limit to the number of samples or test results.		
Output of colourful and monochrome report quality plans, fences (sections), tables, and histograms that highlight the fails and outliers filtered for user definable determinands, site sub divisions, and determinand groups (i.e. Organics, PAHs).		•
Export reports as PDF, BMP, JPG, DXF, GDW	•	•
Filter reports for outliers, sample depth, and depth range such as geology code.		
Use of your existing logs and other gINT reports with the tool.		
Export of selected data, using Input Queries, to Excel for further detailed analysis.		
Export of contouring data.		
Connect to GIS Software.		
Free technical support covering installation, licensing issues and any other support needed to keep your Tool running.		
Comprehensive PDF manual.		



Training and Support Options

- Free support covering installation, licensing issues and code maintenance.
- 30 min WebEx training and 30 days full technical support £50.
- Additional technical support at £35/hour.

Customisation Available

For example:

- Custom tools to streamline importing of data.
- Custom reports.
- Additional statistical test for Contaminated Land Tool.

Licensing

- Contaminated Land Tool: Licensed on a per seat basis, and may only be used on computers
 based in an office that holds a primary license of gINT Professional and a license of this Tool.
 This Tool may be installed on multiple computers within a licensed office, but may only be run
 concurrently by PC's numbering up to the number of Tool licenses held.
- Basic Tools: Licensed on a per office basis.

System Requirements

- Requires gINT version 6.1.032 or later.
- Minimum hardware as specified by gINT Software.

All Prices Exclude VAT.

Prices may change without notice.

11/01/2005

Contact

Leeke Associates Ltd

The Courtyard 147 Worcester Road Hagley West Midlands DY9 0NW

Tel: 01562 882976 Fax: 01562 882164

Email: gint@leekeassociates.co.uk

Web: www.leekeassociates.co.uk/ginttools.htm

